



AOGEO Task Group 11: Data hubs and cubes

An Australian perspective September 2022

Maggie Arnold | Assistant Director, National Planning and International Relations, Space Division

GEOSCIENCE AUSTRALIA

Our mission is to be the trusted source of information on Australia's geology and geography for government, industry and community decision making.

This will contribute to a safer, more prosperous and well-informed Australia.

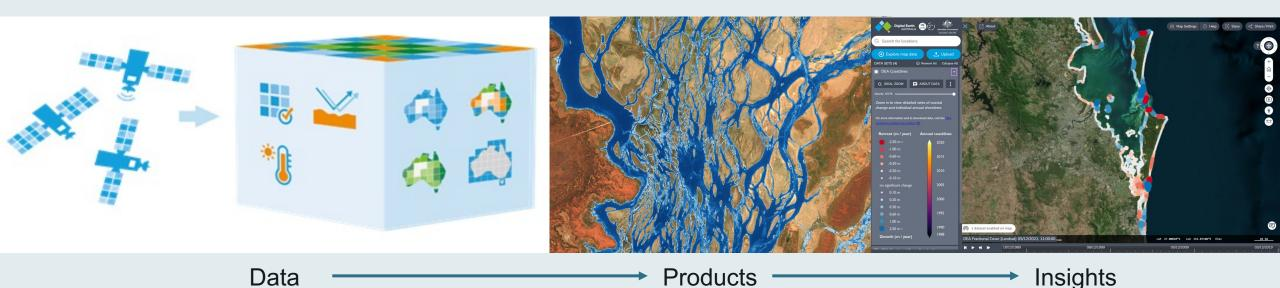


Space and spatial integration Spatial Space Space provides data for Spatial applications underpin spatial applications the values of space capabilities

Development opportunities for a location-enabled Australia

Digital Earth Australia – Open Data Cube

- Making satellite data accessible and manageable
- Free, open, national-scale satellite imagery
- Changes in the Australian landscape in unprecedented detail



Digital Earth Australia Products

- Explore and quantify patterns of change over time
- Multiple applications, including climate change

www.dea.ga.gov.au/products



DEA Land Cover

Continent-scale annual maps of Australia's land cover since 1988


View product **₹**



DEA Hotspots

National bushfire monitoring system to detect areas of high infrared radiation to identify potential fire locations

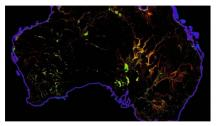
View product →



DEA Surface Reflectance

Baseline data from Landsat and Sentinel-2 satellites, validated, calibrated and adjusted for Australian conditions

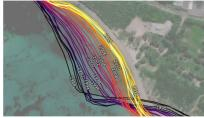
View product →



DEA Water Observations

Continent-scale map of surface water that classifies each pixel from Landsat satellite imagery as wet, dry or invalid


View product →



DEA Coastlines

Satellite data combined with tidal modelling to map typical annual locations of mean sea level coastlines since 1988

View product →



DEA Intertidal Elevation

Australia's intertidal zone mapped in 3D, providing 25 m resolution elevation data of beaches, tidal flats and shores

View product →



DEA Intertidal Extents

Lowest and highest observed tides for a chosen geographic cell, revealing the satellite-observed tidal range

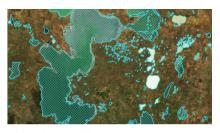
View product →



DEA High and Low Tide Imagery

Cloud-free mosaics of the Australian coast. calculating geometric medians of highest and lowest 20% of tides

View product →



DEA Waterbodies

Mapping of more than 300,000 waterbodies across Australia with wet surface area present more than 10% of the time

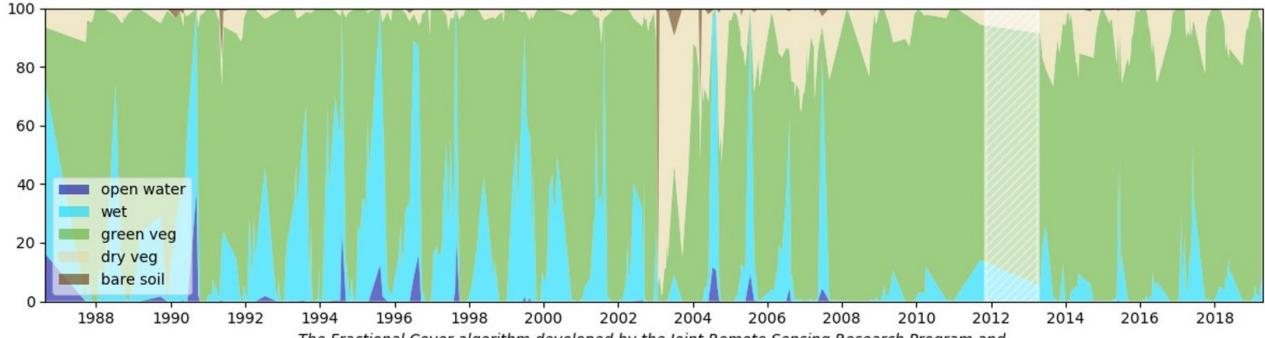
View product →



Ginini Flats Wetlands







Digital Earth Africa

- Open, free, accessible and country agnostic
 Earth observation data
- Empowering decision makers across Africa to take climate action
- Cost effective solutions for countries to set up independent, country-led and owned, national greenhouse gas inventory systems for reporting, mitigation and adaptation













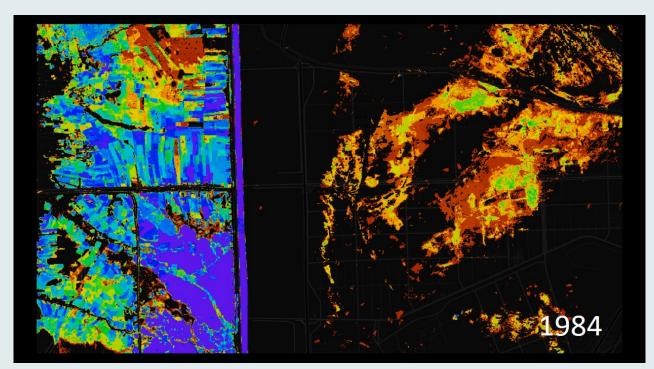




Applications

Digital Earth AFRICA

- Monitoring fragile ecosystems
- Limiting deforestation and assessing reforestation
- Rapid natural disaster assessment and mitigation
- Monitoring of coastal erosion for urban planning



Water Observations from Space – Annual water summaries showing irrigation practices over Egypt

- Land cover mapping and change detection
- National inventory reporting
- Water mapping for availability and supply
- Crop mapping for climate resilient cropping



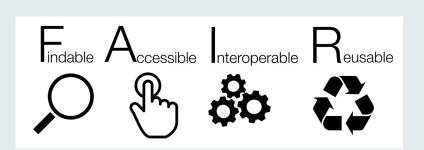
Crop area map – mapping agricultural practices in Morocco

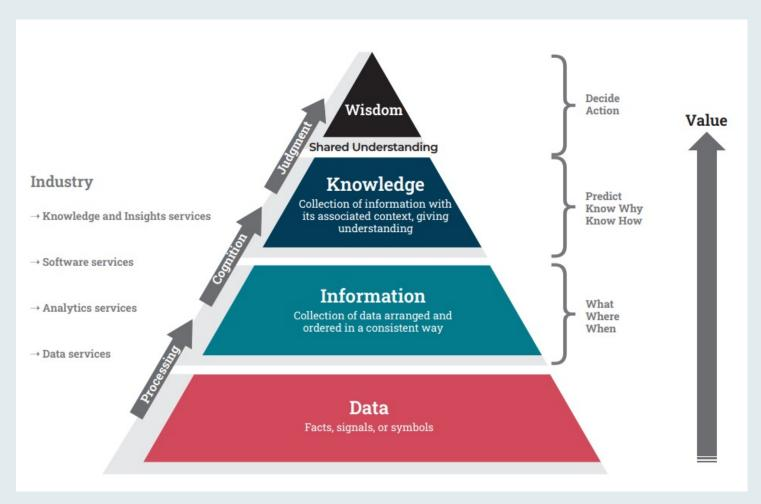
@DEarthafrica

Future Data Needs









https://geospatialmedia.net/pdf/GKI-White-Paper.pdf





Further information

www.ga.gov.au

